

Community Infrastructure Levy

Charging Schedule

Document WL 001

West Lindsey Community Infrastructure Levy Charging Schedule

Implementation

WEST LINDSEY DISTRICT COUNCIL Charging Schedule

Name of Charging Authority	West Lindsey District Council		
Rates (£m) at which CIL is to be chargeable	CIL will be charged in Pounds Sterling (£) per square metre at differential rates according to the type of development and by location as set out in the Commercial and Residential Tables of this Schedule.		
Charging Zones	The Charging Zones to which CIL will be applied are those as identified on the tables and maps as set out within this Schedule.		
How the Chargeable amount will be Calculated	The charging authority will calculate the amount of CIL chargeable to a qualifying development utilising the formula set out in Part 5 of the CIL Regulations. In summary (and subject to any changes that have occurred or may occur as a result of future amendments to the Regulations) the amount of CIL chargeable will be calculated as follows: CIL Rate x Chargeable Floor Area x BCIS Tender Price Index (at Date of Planning Permission) / BCIS Tender Price Index (at Date of Charging Schedule) The Chargeable Floor Area makes allowance for previous		
	development on the site. The net chargeable floor area amounts to the gross internal area of the chargeable development less the gross internal area of any existing buildings that qualify for exemption on the site. This summary does not take account of every aspect of the Regulations.		
	Further information, for example, on exemptions from paying CIL		
Further Information	will be available on the charging authority's webpages in due course. In many cases, this will be via links to national guidance.		

WEST LINDSEY DISTRICT COUNCIL CIL CHARGING RATES (£ per Sqm)

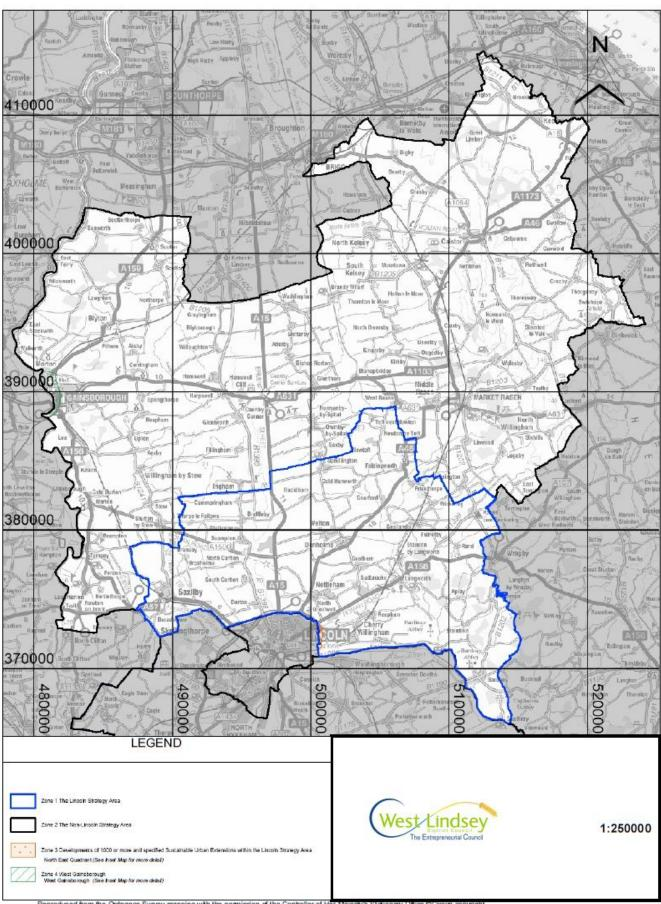
WEST LINDSEY DISTRCT COUNCIL CIL CHARGING SCHEDULE RESIDENTIAL CHARGING ZONES				
		Charge Per Square Metre (houses)	Charge Per Square Metre (apartments)	
Zone 1	Lincoln Strategy Area (LSA)	£25	£0	
Zone 2	Non Lincoln Strategy Area	£15	£0	
Zone 3	North East Quadrant Sustainable Urban Extension.	£20	£0	
Zone 4	Gainsborough West (as shown shaded green on the charging schedule map of Gainsborough)	£0	£0	

WEST LINDSEY DISTRCT COUNCIL CIL CHARGING SCHEDULE COMMERCIAL CHARGING ZONES (APPLICABLE TO WHOLE DISTRICT)			
Convenience Retail	£40		
All other uses*	£0		

^{*}Convenience retail is defined as everyday items including food, drink and non-durable household goods

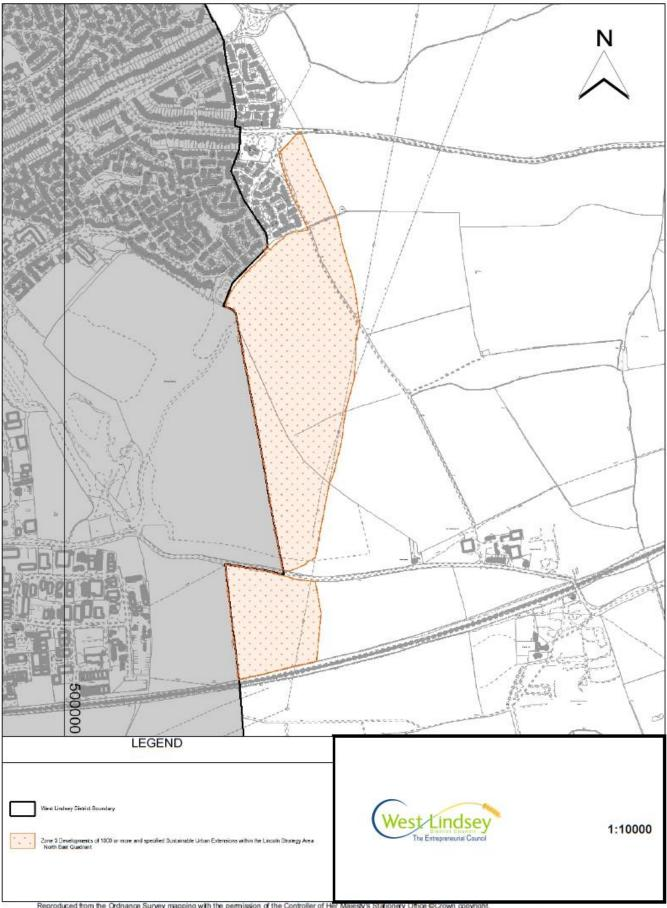
^{**}All other uses' and the £0 rate include comparison retail and retail warehousing.

West Lindsey District Council Community Infrastructure Levy Draft Charging Schedule Zones 1, 2, 3 and 4



Reproduced from the Ordnance Survey mapping with the permission of the Controller of Her Majesty's Stationery Office ©Crown copyright. Unauthorised reproduction infringes ©Crown copyright and may lead to prosecution or divil proceedings.
City of Lincoln Council Licence No. LA 100018414 North Kesteven District Council Licence No. LA 100017926 West Lindsey District Council Licence No. LA 100018701 Date 11 April 2016

West Lindsey District Council Community Infrastructure Levy Draft Charging Schedule Zone 3 Inset Map North East Quadrant



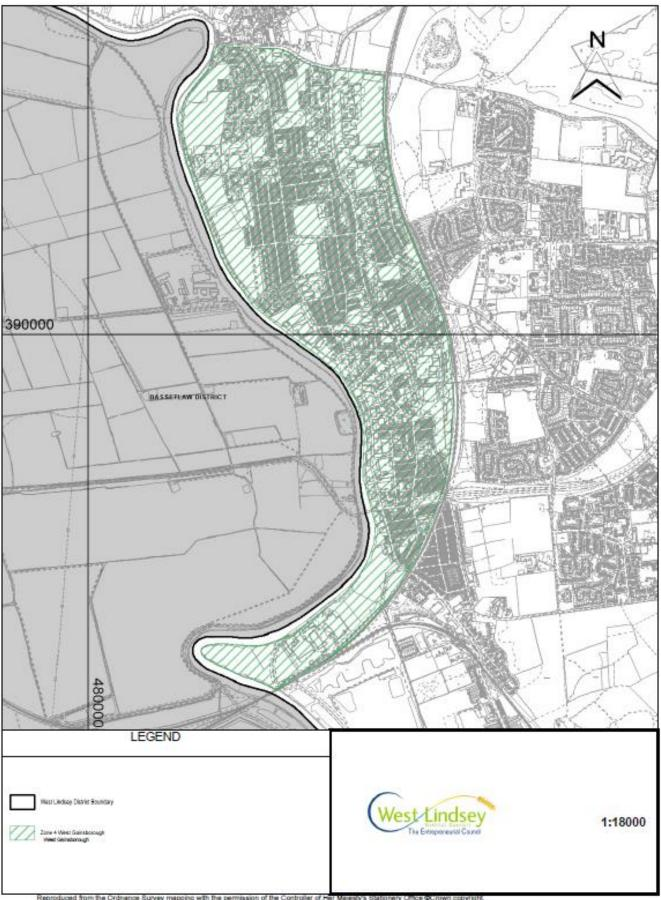
Reproduced from the Ordnance Survey mapping with the permission of the Controller of Her Majesty's Stationery Utrice @Crown copyright.

Unauthorised reproduction infringes @Crown copyright and may lead to prosecution or civil proceedings.

City of Lincoln Council Licence No. LA 100018414 North Kesteven District Council Licence No. LA 100017926 West Lindsey District Council Licence No. LA 100018701

Date 11 April 2016

West Lindsey District Council Community Infrastructure Levy Draft Charging Schedule Zone 4 Inset Map West Gainsborough



Reproduced from the Ordnance Survey mapping with the permission of the Controller of Her Majesty's Stationery Uffice &Crown copyright.
Unauthorised reproduction infringes &Crown copyright and may lead to prosecution or civil proceedings.
City of Lincoln Council Licence No. LA 100018414 North Kesteven District Council Licence No. LA 100017928 West Lindsey District Council Licence No. LA 100018701
Date 11 April 2016